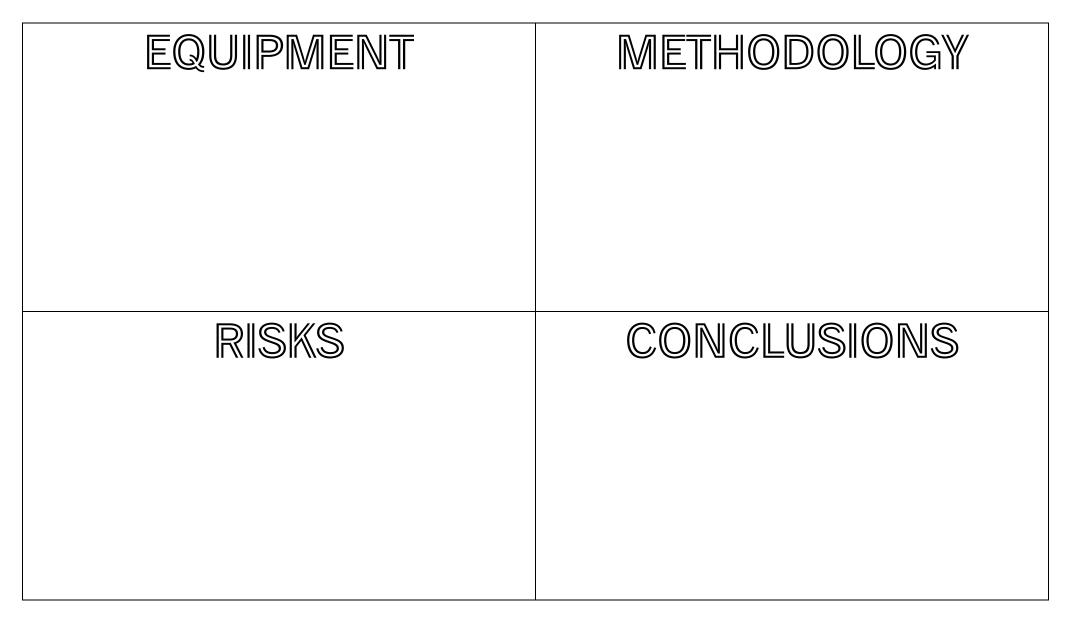
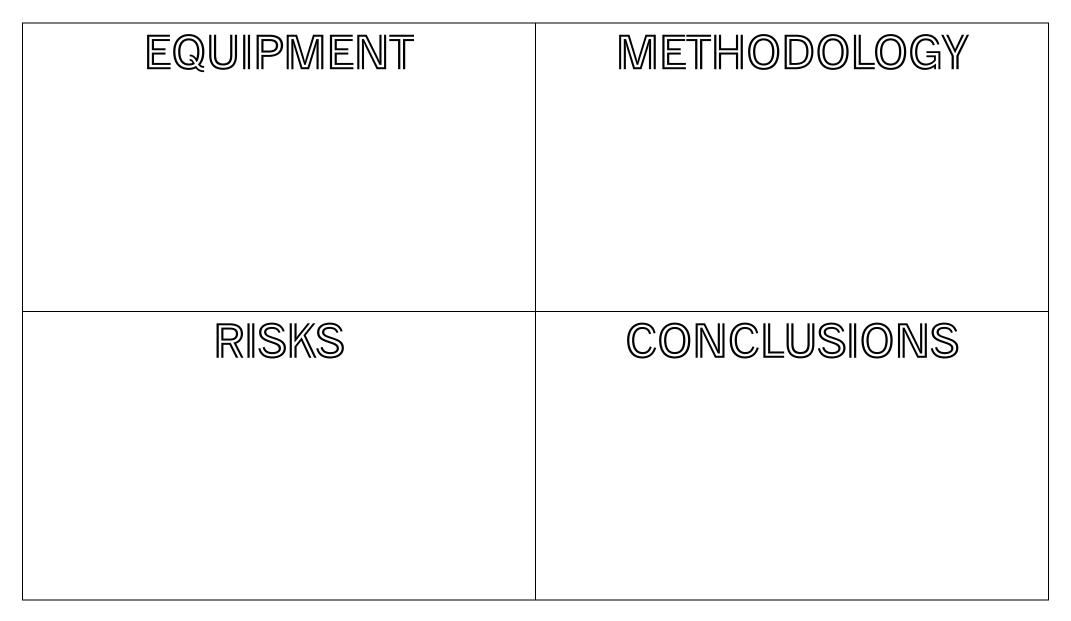
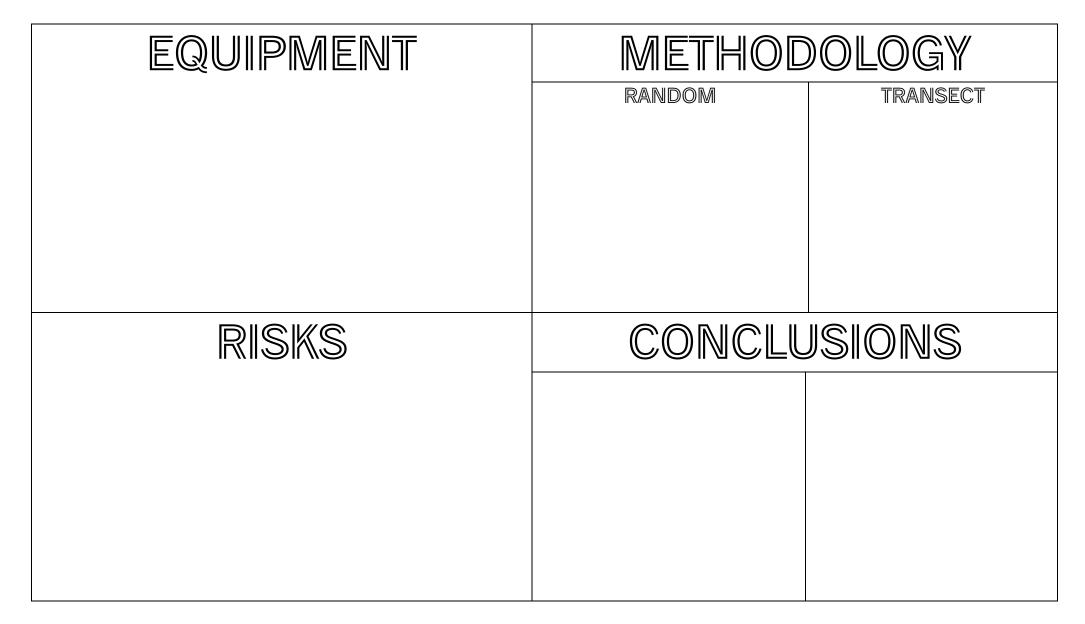
# FIELDWORK 1 THE VELOCITY OF THE RIVER



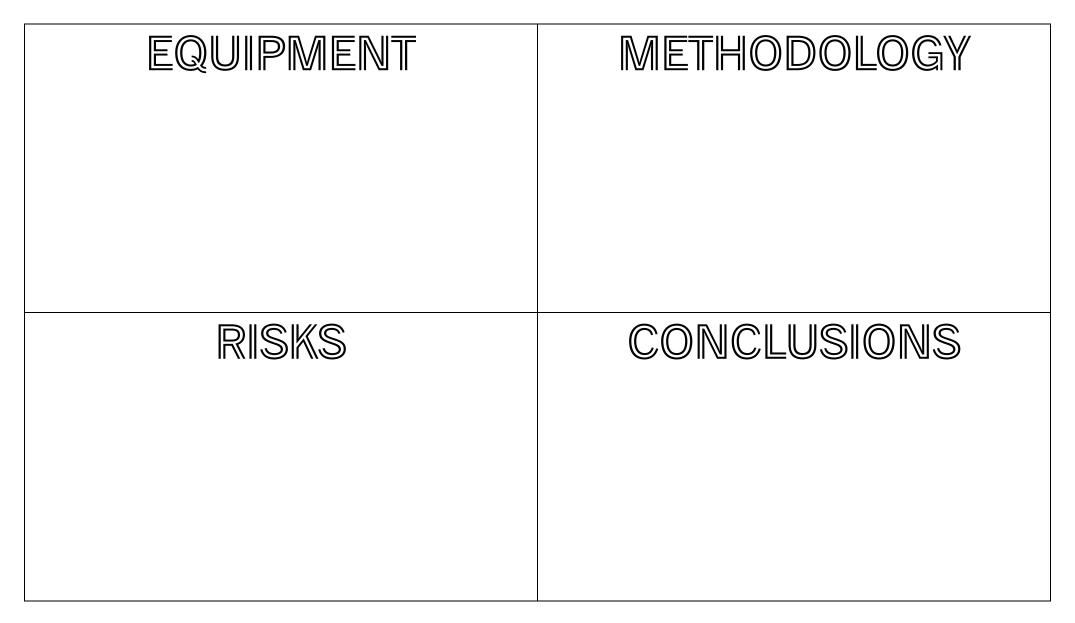
# FIELDWORK 2 THE DEPTH OF THE RIVER



#### FIELDWORK 3 USING QUADRATS



#### FIELDWORK 4 MEASURING SEDIMENT



#### FIELDWORK 5 QUESTIONNAIRES

SAMPLING	METHODOLOGY
RANDOM	
SYSTEMATIC	
OPPORTUNISTIC	
RISKS	CONCLUSIONS

## FIELDWORK 6 ENVIRONMENTAL SURVEYS

